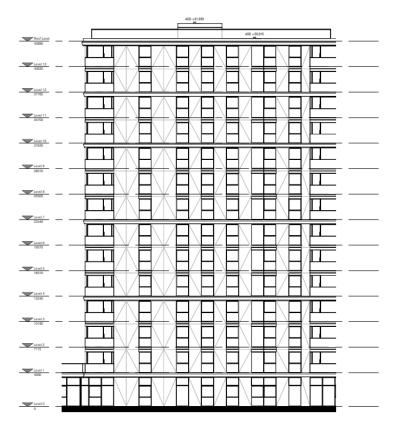
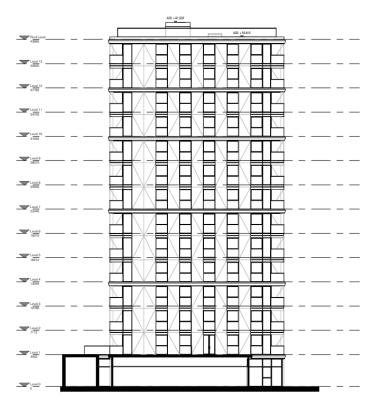


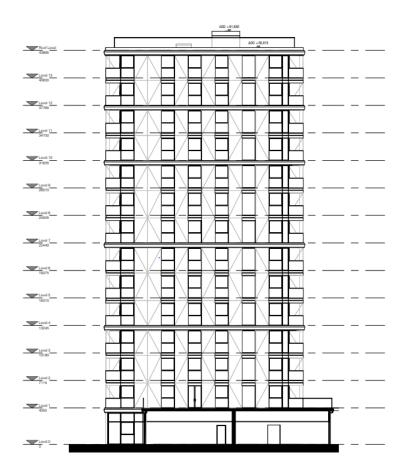
Block A -Elevation 1



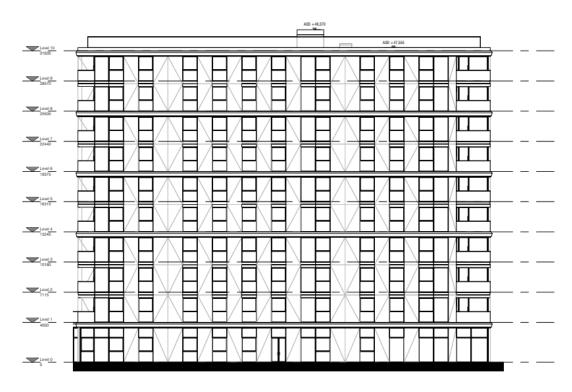
Block A -Elevation 3



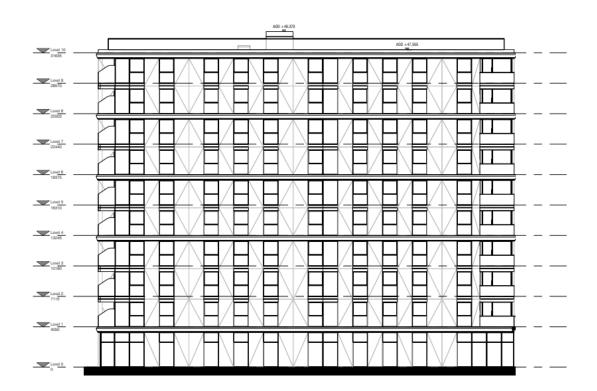
Block A -Elevation 2



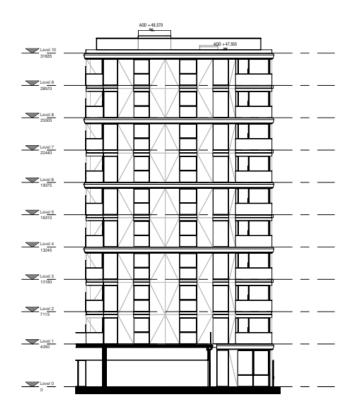
Block A -Elevation 4



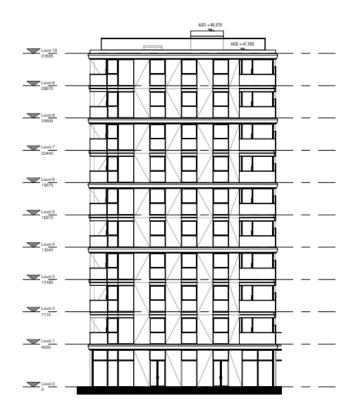
Block B -Elevation 1



Block B -Elevation 3



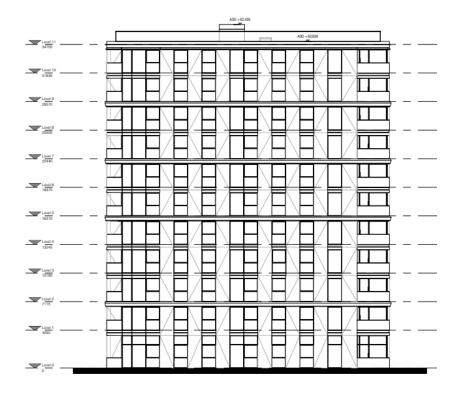
Block B -Elevation 2



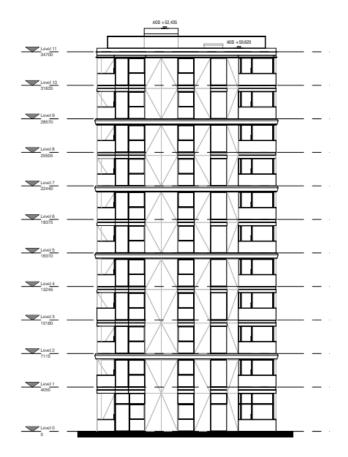
Block B -Elevation 4



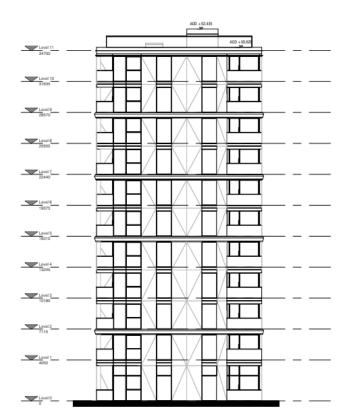
Block C -Elevation 1



Block C -Elevation 3



Block C -Elevation 2



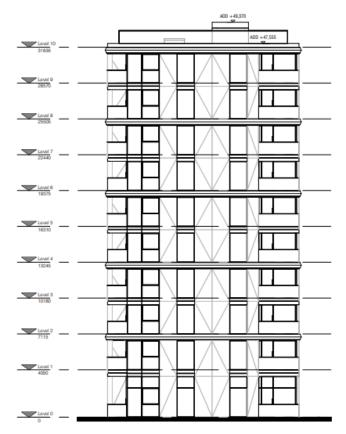
Block C -Elevation 4



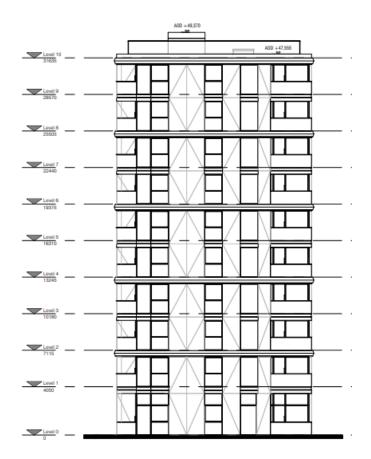
Block D -Elevation 1



Block D -Elevation 3



Block D -Elevation 2



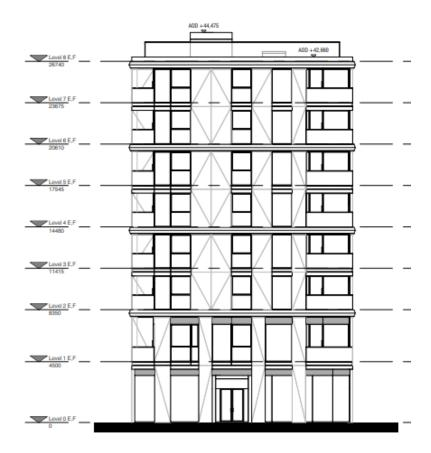
Block D -Elevation 4



Block E -Elevation 1



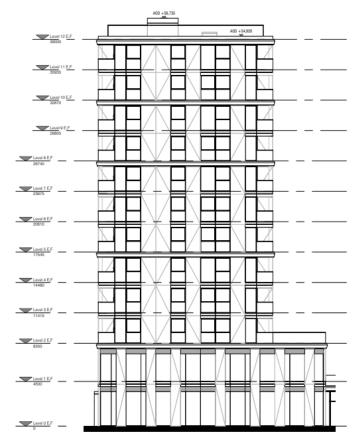
Block E -Elevation 3



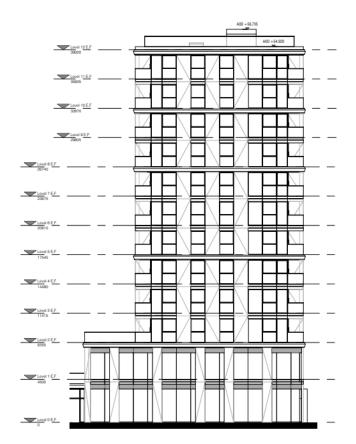
Block E -Elevation 2



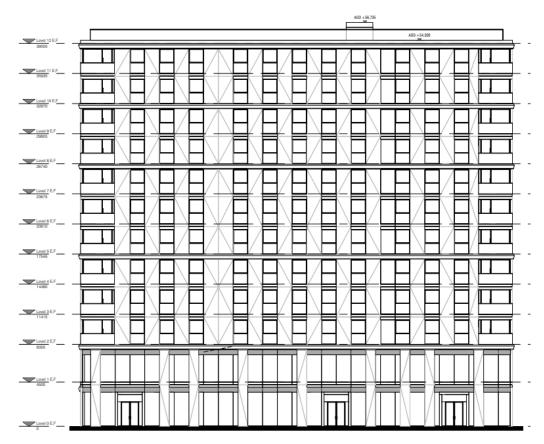
Block E -Elevation 4



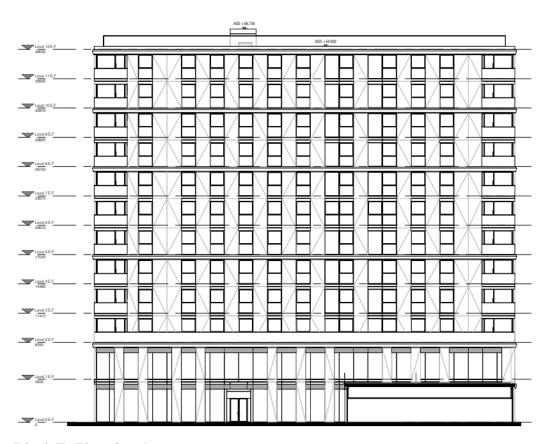
Block F -Elevation 1



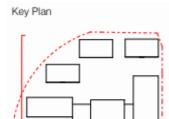
Block F -Elevation 3



Block F -Elevation 2

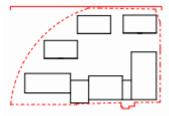


Block F -Elevation 4

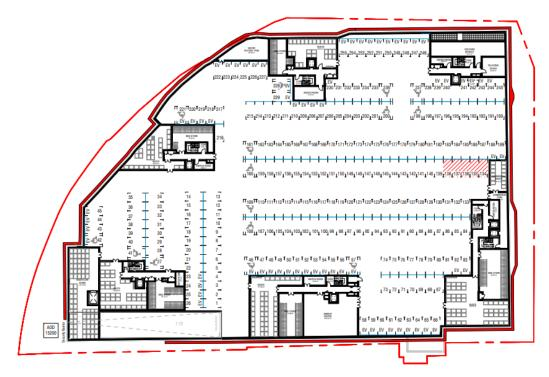




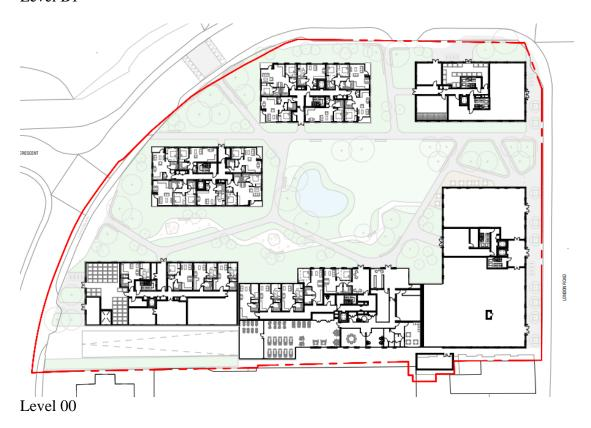
Key Plan







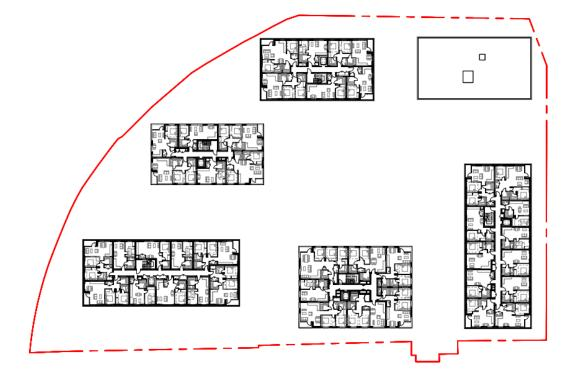
Level B1



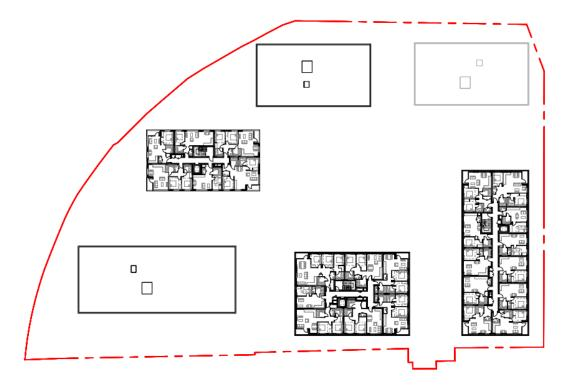




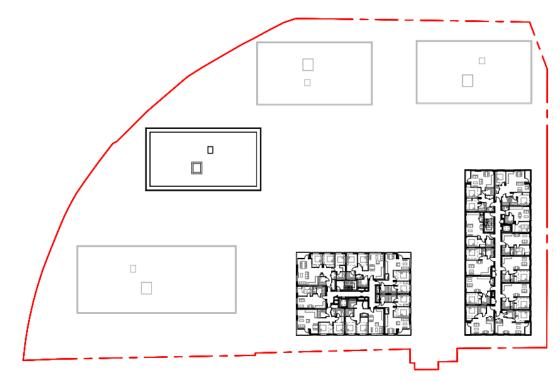
Level 03



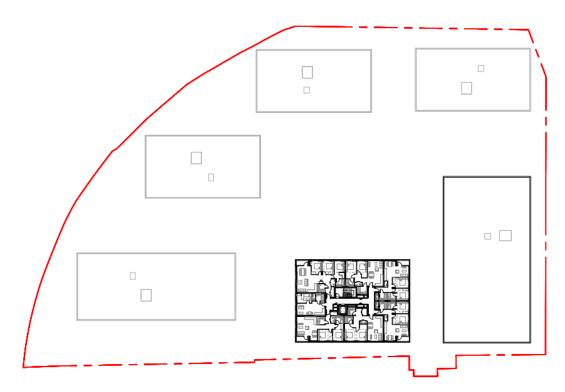
Level 08



Level 10



Level 11



Level 13



Illustrative Landscape Aerial Plan

